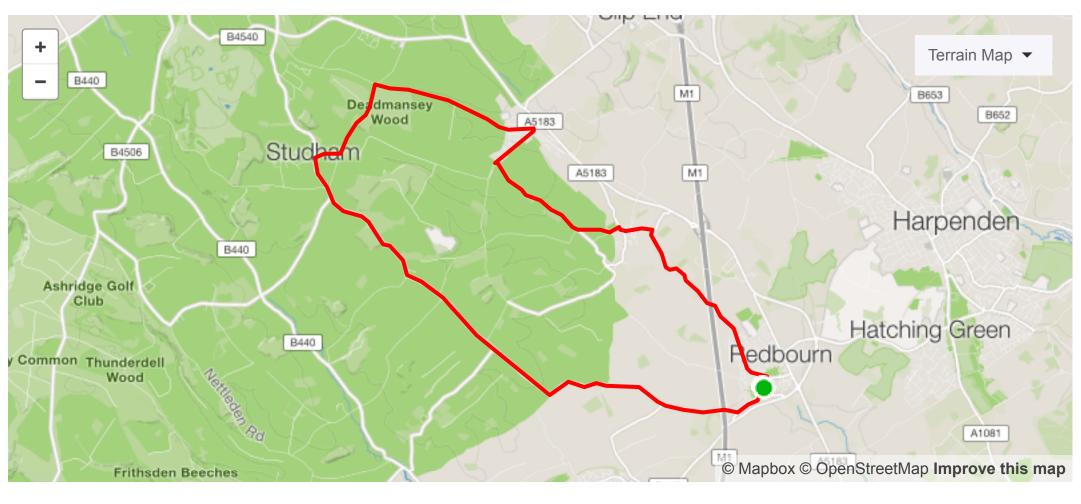
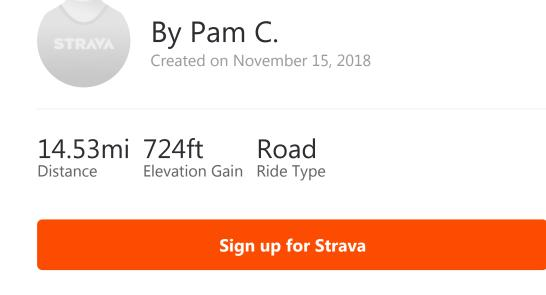
Strava Cycling Route

From Redbourn to Studham. A circular route leaving Redbourn and passing through the villages of Flamstead, Markyate and Studham. All three villages have pubs and Flamstead and Markyate also have village shops where refreshments can be purchased. This route is on quiet lanes although there may be some fast moving traffic.






_							
600 ft -							
500 ft							
400 ft	V						
300 ft							
0.0 mi	2.0 mi	4.0 mi	6.0 mi	8.0 mi	10.0 mi	12.0 mi	14.0 mi

Segments

Name	Distance	Elev. Diff.	Avg. Grade
Race to the Chequers	2.62 mi	13 ft	-0.0%
Gaddesden sprint	0.07 mi	30 ft	7.2%
Gaddesden Flat Out	1.39 mi	63 ft	-0.9%
Gaddesden Row Sprint	0.57 mi	27 ft	-0.9%
Redbourn Sign Sprint	0.22 mi	11 ft	-0.9%
STAR WARS	0.66 mi	72 ft	-2.0%
Gaddesden Lane down to M1	2.08 mi	167 ft	-1.5%
Gaddesden lane flat out	0.34 mi	25 ft	-1.3%
the last kilo	0.59 mi	37 ft	-1.2%
The last ten	0.17 mi	11 ft	-1.2%

Strava Routes

Make the most of your run or ride with Strava Routes. They're community curated and backed by Strava activity data to help you choose the right roads and paths. Learn more



Our Community Follow Support Bu