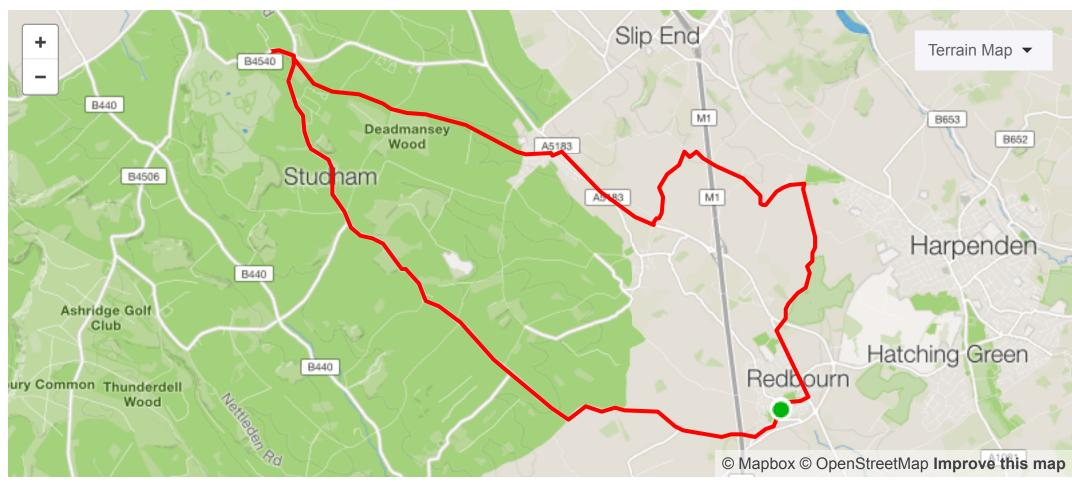
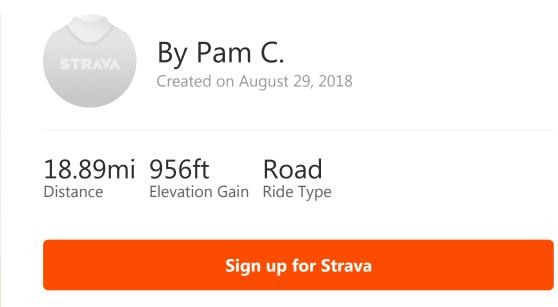
Strava Cycling Route

From Redbourn to Whipsnade Tree Cathedral. A circular route to visit the tree cathedral which commemorates lives lost in the First World War. The route passes through Studham and Markyate where there are pubs and a village shop.






_										
700 ft –										
600 ft –										
500 ft –										
400 ft –										
300 ft –										
0.0	mi 2.0	mi 4.0	mi 6.0	mi 8.0	mi 10.0) mi 12.0) mi 14.0) mi 16.0) mi 18.0	mi

Segments

Name	Distance	Elev. Diff.	Avg. Grade
M1 to corner farm	2.21 mi	162 ft	1.3%
M1 - Clement's End	5.55 mi	295 ft	1.0%
Gaddesden Ln Hill Sprint	0.13 mi	24 ft	3.4%
Mount Gaddesden	0.57 mi	82 ft	2.7%
Tower of Power	1.41 mi	62 ft	0.8%
Gaddesden Row Kilo - leg 1	0.72 mi	30 ft	0.8%
The Dip.	0.20 mi	75 ft	-3.8%
Jockey's End	0.45 mi	41 ft	0.2%
Byslips road climb long.	1.27 mi	61 ft	0.5%
Little Shit!!	0.15 mi	24 ft	3.0%

Strava Routes

Make the most of your run or ride with Strava Routes. They're community curated and backed by Strava activity data to help you choose the right roads and paths. Learn more



Our Community